In-Flight Icing Users Technical Interchange Meeting (TIM)

Washington, DC 25-26 February 2015

Sponsor: National Center for Atmospheric Research

P.O. Box 3000 Boulder, CO 80307

Host Facility: UCAR Office Downtown Washington, DC

1201 New York Ave, NW 4th Floor Washington, DC 20005

1. TIM OVERVIEW

1.2 TIM DESCRIPTION AND THEME

- The National Center for Atmospheric Research (NCAR) is sponsoring a workshop to discuss the safety and efficiency impacts of in-flight icing on the National Airspace System (NAS) and also internationally. The Federal Aviation Administration (FAA) is assisting in organizing the workshop. The goal of the workshop is to bring together diverse representatives from throughout the aviation industry in order to:
 - Promote a common understanding of the impacts of icing conditions on various elements of the NAS, such as air traffic management, airline flight operations, general aviation, and aviation weather forecasting;
 - o Examine on-going research and development of icing mitigation capabilities; and
 - ⊕ Explore possible government and industry cooperative efforts to address in-flight icing issues.
- Topics for presentation and discussion include:
 - User community perspectives (airlines, dispatchers, pilots, safety, international, weather forecasters);
 - Observing and reporting Icing conditions;
 - Icing forecasting; and
 - Future challenges (data access, new capabilities, probabilistic forecasting, building business cases, visions).

1.2 TIM CHAIR/CO-FACILITATOR

Chair: Dr. Marcia Politovich, NCAR

Email: marcia@ucar.edu

Co-Facilitator: Dino Rovito, FAA Email: dino.rovito@faa.gov

1.3 TIM REGISTRATION

Registration may be accomplished by sending an email to Rhonda Moore (rhonda@ucar.edu) with your name, title, organization, email address, and phone number. Please include contact information on each participant that will be attending from your organization.

1.4 TIM ATTIRE

Business Casual is recommended for the workshop attendees.

1.5 TIM AGENDA

The preliminary agenda for the In-flight Icing Users TIM is given below.

In-Flight Icing Users TIM Draft Agenda

Day 1: Wednesday, February 25, 2015

Introduction, Opening Comments			
Intro/Logistics – Marcia Politovich, NCAR	(8:30-8:45 am)		
Opening Talk: Expectations, Background, Goals Dino Rovito, FAA,	(8:45-9:00 am)		
Perspectives and Overviews NTSB: Safety– Don Eick, Senior Meteorologist, NTSB FAA Icing Steering Committee - Tom Bond, FAA Chief Scientist for Icing General Aviation Users – Paul Deres, AOPA Air Safety Institute Thoughts on Icing from a Pilot – John Hazlet, RACCA Q&A Session	(9:00–9:20 am) (9:20-9:40 am) (9:40-10:00 am) (10:00-10:20 am) (10:20-10:30 am)		
BREAK (10:30-10:50 am)			
Perspectives and Overviews (cont.) NCEP/AWC: Current and future products – Brian Pettegrew, AWC Appendix O – Roger Sultan, FAA Flight Standards Q&A Session	(10:50-11:10 am) (11:10-11:30 am) (11:30-11:45 am)		
LUNCH (11:45 - 1:00 pm)			
Related R&D Efforts			

High Ice Water Content (HIWC) –update by Tom Bond , FAA	(1:00-1:45 pm)
Current State of Aviation Weather Research Program and	
other Research – Marcia Politovich, NCAR	(1:45-2:15 pm)
Radar Detection of Icing – David Serke, NCAR	(2:15-2:35 pm)

BREAK (2:40-3:00 pm)

Research Topics:	Current Status,	Future Plans
------------------	-----------------	---------------------

Model Development - Brad Ferrier, NCEP	(3:00-3:20 pm)
Satellite Detection of Icing – Pat Minnis and Bill Smith, NASA LaRC	(3:20-3:40 pm)
Onboard Icing Sensors – Jamie Braid, Panasonic Weather Services	(3:40-4:10 pm)
Sensors and Programs for Inflight/Engine Icing - Darrel Baumgardner,	
Droplet Measurement Technologies	(4:10-4:30 pm)
Q&A and Recap Steve Abelman, FAA, moderator	(4:30-4:45 pm)

Day 2: Thursday, February 26, 2015

Day 2 Overview – Marcia Politovich, NCAR; Dino Rovito, FAA, NextGen Aviation Weather Division

International Icing Products and Concerns

UK Met Office - Cyril Morcrette, UK Met Office (remotely)	(8:40-9:00 am)
ADWICE Icing Tool - Frank Kalinka, DWD (Germany)	(9:00-9:20 am)
FAA International Activities – Steven Albersheim , FAA	(9:20-9:40 am)
NCEP International Activities – Matt Strahan or Brian Pettegrew, AWC	(9:40-10:00 am)
Q&A Session	(10:00-10:10 am)

BREAK (10:10-10:30 am)

Specific User Needs

A Pilot's Viewpoint- Steven Green, Flight Ops Research	(10:30-10:50 am)
An Airline Perspective – Rick Curtis, A4A Met Committee	(10:50-11:10 am)
Air Traffic Control/Traffic Management – Matt Tucker, FAA	(11:10-11:30 am)
Icing Weather Training – Scott Dennstaedt , Aviation Weather	,
Workshops	(11:30-11:50 am)
Q&A Session	(11:50 am- Noon)

LUNCH (Noon - 1:00 pm)

Terminal Area Icing Weather Information for NextGen (TAIWIN) update - **Jim Riley**, FAA (1:00-1:30 pm)

Panel Discussion on Forecasting – moderated by **Steve Abelman**, FAA (1:30-3:00 pm) Representatives from research, forecast provider and user organizations discuss various aspects of icing forecasting from research, modeling, product generation, how forecasts are used, what is needed. The panel will also address issues, challenges, questions and comments from the two days of presentations.

Panel Participants: Tom Bond or Roger Sultan (FAA AVS), Marcia Politovich (NCAR), Rick Curtis (Southwest Airlines), NWS Representative, others

BREAK (3:00-3:20 pm)

Open Discussion/Wrap Up: Steve Abelman, FAA, moderator (3:20-4:00 pm)

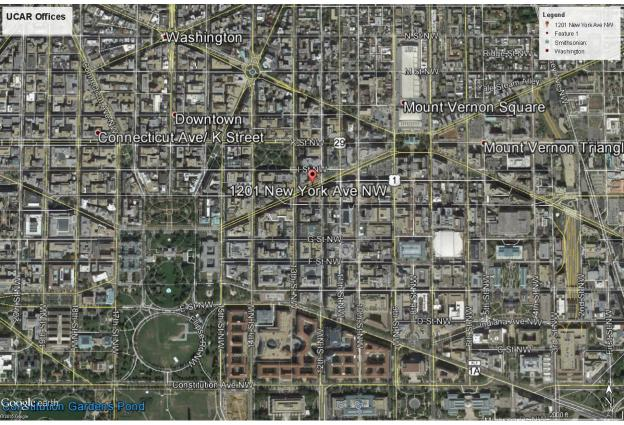
TIM LOCATION AND VENUE

1.6 VENUE MAP OVERVIEW

The venue for the Icing TIM is the University Center for Atmospheric Research (UCAR) Office Conference Center, located on the fourth floor of 1201 New York Avenue Northwest, Washington DC, 20005.

https://www.google.com/maps/place/1201+New+York+Ave+NW,+Washington,+DC+20005/@38.900 981,-77.028582,17z/data=!3m1!4b1!4m2!3m1!1s0x89b7b79410867543:0x7f26066883b852d2







A METRO map and directions to 1201 New York Ave, NW, Washington, DC 20005 can be found at http://www.wmata.com/rail/maps/find_station.cfm#

Driving: From Arlington VA take GW Memorial Pkwy south or Curtis Memorial Pkwy east or Arlington Blvd east to Theodore Roosevelt Bridge into DC and take Constitutional Ave east for about 2miles and turn left on 12th street and travel north 5 blocks crossing over New York Ave. The UCAR Office is the first building on your left on the north side of New York and 12th and on the corner. The address is 1201 New York Ave, NW, Washington DC 20005 (4th floor).

From BWI take 295 south over top of 495 beltway and travel 4 more miles south to New York west across Bladensburg Road, then Florida Ave, and then continue to and around Mount Vernon Square back on to New York for 3 more blocks to 12th Street. Turn right going north on 12th St and Office building is immediately located there on the NW corner (1st building on 12th on the left side).

From DULLES take Toll road to I66 east to Theodore Roosevelt Bridge to Constitutional Ave and go about 2 miles to 12th street and turn left and travel north for 5 blocks to New York Ave. Cross over New York on 12th heading north and on the corner to your left is the UCAR Office at 1201 New York Ave, NW, Washington DC 20005 (4th floor).

From Tysons Corner take I66 east or the same direction from there as from DULLES listed immediately above.

Public Transportation and Walking

Take Silver, Orange, Blue or Red metro lines to "Metro Center Metro Station" and come up to street level and walk 2 blocks north on 12th Street, NW DC, to New York Avenue. Cross over New York Ave and the UCAR Office building is on the corner (first building on your left). Total walk distance is ~ 1/5 mile.

If you take the **Silver**, **Orange** or **Blue** Lines to "**McPherson Square Metro Station**," come up to street level at 14th street and walk 2 blocks east on "I" street, NW, DC to 12th street and turn right and walk one block south toward New York Avenue. The UCAR Office is on the corner of New York Ave on your right. Total walk distance ~¼ mile.

For Green or Yellow lines transfer at either L'Enfant Plaza Metro Station and take Silver, Orange or Blue lines 3 station stops to Metro Center or transfer at Gallery Place/Chinatown Metro Station and transfer to Red line one stop to Metro Center. From there follow the directions in the 1st paragraph above.

Attractions and Landmarks

UCAR's Office is located near some of Washington D.C.'s most popular attractions and national landmarks.

- Smithsonian Museums
- National Air and Space Museum
- Restaurants
- United States Post Office
- The National Mall
- The White House
- Off-Street Public Parking

2. HOTEL ACCOMMODATIONS/TRAVEL INFORMATION

There are many good hotels in downtown Washington DC and along the Metro (subway) line and nearby Virginia. Many offer free airport shuttle, and if you fly into Washington Reagan National Airport, and stay near a Metro stop, you should not need a rental car. We have listed some_of the hotels closest to UCAR Offices below and in neighboring Virginia. Also Pentagon City, Crystal City, and Old Town Alexandria in Virginia feature many restaurants and shopping opportunities.

Hotels near Metro Center and McPherson Square Metro Stations closest to UCAR Office

The Westin Washington, D.C. City Center

1400 M Street NW Washington, DC 20005 202-429-1700

http://www.starwoodhotels.com/westin/property/overview/index.html?propertyID=1761

Washington Plaza Hotel

10 Thomas Circle, NW Washington, DC 20005 202-842-1300 http://www.washingtonplazahotel.com/specials-and-packages/?src=mecomm digitalmedia businessbasic

Embassy Suites, Washington D.C. - Convention Center

900 10th Street, NW Washington, DC 20001 202-739-2001

http://embassysuites3.hilton.com/en/hotels/district-of-columbia/embassy-suites-washington-dc-convention-center-WASCCES/index.html

Washington Marriott at Metro Center

775 12th St, NW Washington, DC 20005 202-737-2200

http://www.marriott.com/hotels/travel/wasmc-washington-marriott-at-metro-center/

Courtyard by Marriott Washington Convention Center

900 F Street, NW Washington, DC 20004

http://www.marriott.com/hotels/travel/wascn-courtyard-washington-convention-center/

Grand Hyatt Washington

1000 H Street, NW Washington, DC 20001 202-582-1234

http://grandwashington.hyatt.com/en/hotel/home.html

Hilton Garden Inn Washington DC Downtown

815 14th St, NW Washington, DC 20005 202-682-8637

http://hiltongardeninn3.hilton.com/en/hotels/district-of-columbia/hilton-garden-inn-washington-dc-downtown-DCACHGI/index.html

Renaissance Washington DC Downtown

999 Ninth St, NW Washington, DC 20001 202-898-9000

http://www.marriott.com/hotels/travel/wasrb-renaissance-washington-dc-downtown-hotel

Residence Inn Washington, DC Downtown

1199 Vermont Ave, NW Washington, DC 20005 202-898-1100

http://www.marriott.com/hotels/maps/travel/wasdc-residence-inn-washington-dc-downtown/

Hotels near L'Enfant Plaza Metro Station

Mandarin Oriental

1330 Maryland Ave SW Washington, DC 20024 202-554-8588

www.Mandarinoriental.com/Washington/

Holiday Inn Washington-Capital

550 C St SW Washington, DC 20024 202-479-4000

http://www.ing.com/holidayinn/hotels/us/en/washington/wassm/hoteldetail

Hotels near Pentagon City (Virginia) Metro Stop (Yellow Line)

The Ritz Carlton Pentagon City

1250 South Hayes St Arlington, VA 22202 703-415-5000

http://www.ritzcarlton.com/en/Properties/PentagonCity/Default.htm

Residence Inn Arlington Pentagon City

550 Army Navy Drive Arlington, VA 22202

http://www.marriott.com/hotels/travel/waspt-residence-inn-arlington-pentagon-city/

Double Tree by Hilton Hotel Washington

300 Army Navy Drive Arlington, VA 22202 703-416-4100

http://doubletree3.hilton.com/en/hotels/virginia/doubletree-by-hilton-hotel-washington-dc-crystal-city-DCAAEDT/index.html

Hotels near Crystal City (Virginia) Metro Stop (Yellow Line)

Crystal Gateway Marriott

1700 Jefferson Davis Highway Arlington, VA 22202 703-920-3230

http://www.marriott.com/hotels/travel/wasgw-crystal-gateway-marriott/

Crystal City Marriott at Reagan National Airport

1999 Jefferson Davis Highway Arlington, VA 22202 703-413-5500

http://www.marriott.com/hotels/travel/wascc-crystal-city-marriott-at-reagan-national-airport/

Crown Plaza Hotel Washington National Airport

1480 Crystal Drive Arlington, VA 22202 703-416-1600

http://www.crowneplaza.com/hotels/us/en/arlington/wasna/hoteldetail

Embassy Suites Crystal City – National Airport

1300 Jefferson Davis Highway Arlington, VA 22202 703-979-9799

http://embassysuites3.hilton.com/en/hotels/virginia/embassy-suites-crystal-city-national-airport-WASCRES/index.html

Hampton Inn and Suites Reagan National Airport

2000 Jefferson Davis Highway Arlington, VA 22202 703-418-8181 http://www.hamptoninncc.com/

Radisson Hotel Reagan National Airport

2020 Jefferson Davis Highway Arlington, VA 22202 703-920-8600

http://www.radisson.com/arlington-hotel-va-22202/vaarling

Hotels near King Street (Alexandria, Virginia) Metro Stop (Yellow Line in opposite direction from Reagan National Airport)

Hilton Alexandria Old Town

1767 King Street Alexandria, VA 22314 703-837-0440

http://www3.hilton.com/en/hotels/virginia/hilton-alexandria-old-town-DCAOTHF/index.html

Embassy Suites Alexandria – Old Town

1900 Diagonal Rd Alexandria VA 22314 703-684-5900

http://embassysuites3.hilton.com/en/hotels/virginia/embassy-suites-alexandria-old-town-WASOTES/index.html

Hampton Inn Alexandria-Old Town

1616 King Street Alexandria, VA 22314 703-299-9900

http://hamptoninn3.hilton.com/en/hotels/virginia/hampton-inn-alexandria-old-town-king-st-metro-WASALHX/index.html

Residence Inn Alexandria Old Town South at Carlyle

2345 Mill Road Alexandria, Virginia 22314 703-549-1155

http://www.marriott.com/hotels/travel/wasra-residence-inn-alexandria-old-town-south-at-carlyle/?vsremarsha=NM~N&vsresect=0&vsretype=CNF&vsrebrand=RI&vsrelink=ViewHotelWebsite

Residence Inn Alexandria Old Town/Duke Street

1456 Duke Street Alexandria, VA 22314 703-548-5474

http://www.marriott.com/hotels/travel/wasdk-residence-inn-alexandria-old-town-duke-street

The Westin Alexandria

400 Courthouse Square Alexandria, VA 22314 703-253-8600 http://www.westinalexandria.com/

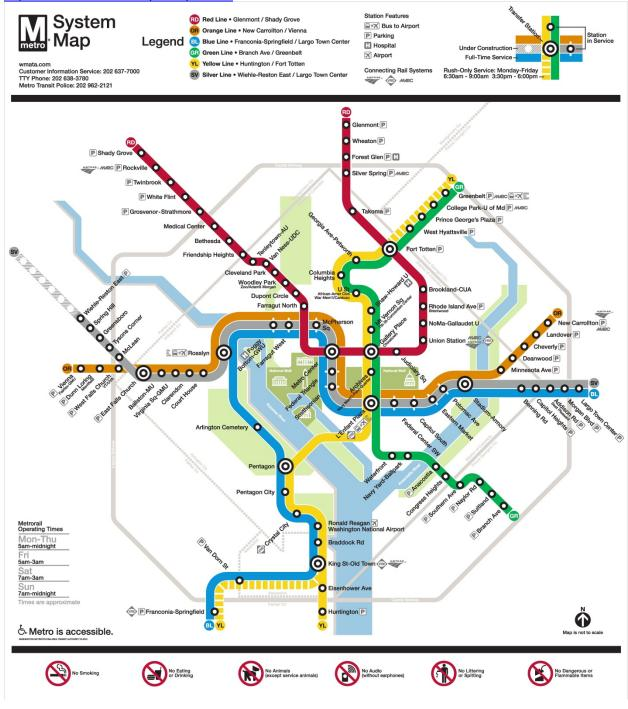
Wyndham Old Town Alexandria

1757 King Street Alexandria, VA 22314 800-428-1932

http://www.extraholidays.com/washington-dc/wyndham-old-town-alexandria.aspx

2.1 WASHINGTON DC METRO (SUBWAY) MAP

http://wmata.com/rail/maps/map.cfm?a



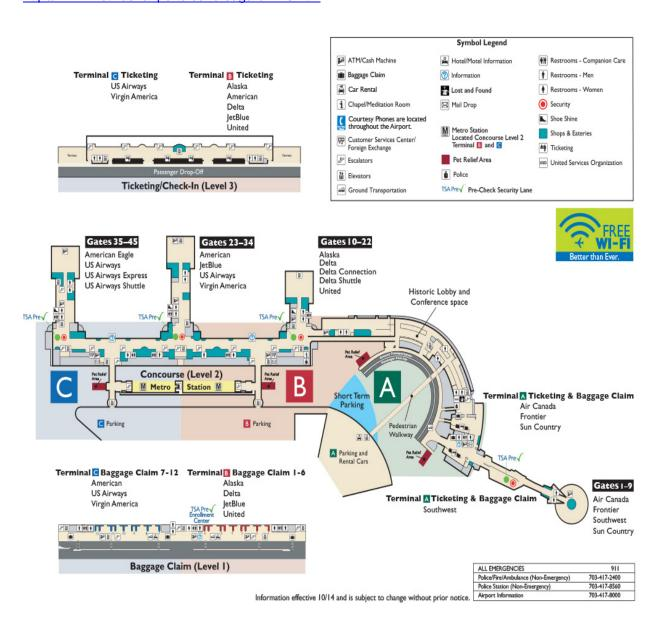
3. WASHINGTON DC AREA AIRPORTS

3.1 RONALD REAGAN WASHINGTON NATIONAL AIRPORT

Ronald Reagan Washington National Airport (DCA) is located in Arlington, VA just across the Potomac River from the Nation's Capital. Built in 1941, the airport's original Terminal, now called Terminal A, is on the National Register of Historic Places. In 1987, the Metropolitan Washington Airports Authority was formed to operate Washington National and Dulles International Airports which were built and owned by the federal government. In 1997, Terminal B/C, designed by Cesar Pelli, was opened with a new roadway and parking garages. The airport features an unequaled view of Washington D.C. and key monuments and quality shopping and dining establishments located before and after security. Reagan National is directly linked to the region's Metrorail system which is adjacent to Terminal B/C. http://www.metwashairports.com/reagan/reagan.htm

DCA GROUND TRANSPORTATION

http://www.metwashairports.com/reagan/1179.htm



3.2 WASHINGTON DULLES INTERNATIONAL AIRPORT



Washington Dulles International Airport (IAD) is located in Chantilly, VA on 12,000 acres of land 26 miles from downtown Washington, DC. The Main Terminal opened in 1962 and was designed by architect Eero Saarinen. Dulles is a major hub for domestic and international air travel with a mixture of legacy and low

fare carriers that provide air service throughout the world. Flights operate from midfield concourses A, B, C and D and from Z-gates connected to the Main Terminal. The Airport has invested in its infrastructure through a major construction program called D2, Dulles Development, which included two parking garages, a new airport traffic control tower, expanded B-gates, a new fourth runway, an automated people mover system called AeroTrain and an expanded International Arrivals Building. The airport is connected to the region's highway system via an Authority-operated, 16-mile Airport Access Highway dedicated to airport users. A 23-mile expansion of the region's Metrorail system is planned to reach Dulles in 2018.

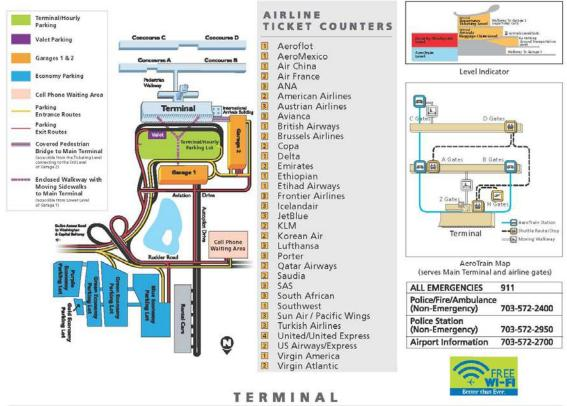
http://www.metwashairports.com/dulles/dulles.htm

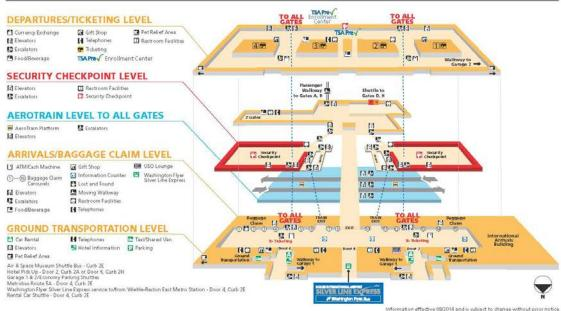
IAD GROUND TRANSPORTATION

http://www.metwashairports.com/dulles/793.htm

MAP OF DULLES AIRPORT

http://www.metwashairports.com/file/iad_terminal_map.pdf





3.3 BALTIMORE/WASHINGTON INTERNATIONAL THURGOOD MARSHALL AIRPORT

Baltimore/Washington International Thurgood Marshall Airport (BWI)

 BWI Marshall Airport set a third straight annual passenger record in 2012. About 22.68 million passengers flew through BWI Marshall in 2012, a 1.3 percent increase over 2011 and a new alltime annual record.

- Two new airlines started service at BWI Marshall in 2012. In July, Condor Airlines started twice-weekly season service between BWI Marshall and Frankfurt, Germany. Frankfurt is a major international destination and an important European hub market. In September, Spirit Airlines began service to Fort Lauderdale and Dallas / Fort Worth.
- BWI Marshall installed a 505 kW solar photovoltaic system on the top level of the Daily Garage. The system was designed to produce over 600,000 kilowatt hours of electricity each year. The BWI Marshall solar project is one measure in a broad energy efficiency program for the Airport.
- In the summer of 2012, construction started on a major terminal enhancement program at BWI Marshall. The work will improve and modernize the passenger terminal and provide new services for travelers. The construction includes: a new, expanded security checkpoint; a secure connector between Concourses B and C with moving sidewalks and other passenger amenities; and an improved Concourse C facility with enhanced airline gate hold rooms and new food and retail space.
- BWI Marshall introduced a complimentary wireless internet option for travelers.
- The Airport continued its comprehensive, multi-year program to rehabilitate and improve runways and airfield pavement. The 2012 work focused primarily on Runway 10-28.

www.bwiairport.com

BWI GROUND TRANSPORATATION

http://www.bwiairport.com/en/travel/ground-transportation



Upper Level Terminal Map



Lower Level Terminal Map

